

India Meteorological Department (Ministry of Earth Sciences)

NATIONAL BULLETIN NO. 3 (BOB/05/2023)

TIME OF ISSUE:2045 HOURS IST

DATED:15.11.2023

FROM: INDIA METEOROLOGICAL DEPARTMENT (FAX NO. 24643965/24699216/24623220)

TO: CONTROL ROOM, NDM, MINISTRY OF HOME AFFAIRS (FAX.NO, 23093750) CONTROL ROOM NDMA (FAX.NO. 26701729) CABINET SECRETARIAT (FAX.NO.23012284, 23018638) PS TO HON'BLE MINISTER FOR S & T AND EARTH SCIENCES (FAX NO.23316745) SECRETARY, MOES (FAX NO. 24629777) H.Q. (INTEGRATED DEFENCE STAFF AND CDS) (FAX NO. 23005137/23005147) **DIRECTOR GENERAL, DOORDARSHAN (23385843)** DIRECTOR GENERAL, AIR (23421105, 23421219) PIB MOES (FAX NO. 23389042) UNI (FAX NO. 23355841) D.G. NATIONAL DISASTER RESPONSE FORCE (NDRF) (FAX NO. 26105912, 2436 3260) DIRECTOR, PUNCTUALITY, INDIAN RAILWAYS (FAX NO. 23388503) CHIEF SECRETARY, ODISHA (FAX NO. 0674-2536660) CHIEF SECRETARY, WEST BENGAL (FAX NO. 033-22144328) CHIEF SECRETARY, ANDHRA PRADESH (FAX NO. 0863-2441029, 08645-246600) CHIEF SECRETARY, TAMIL NADU (FAX NO 044-25672304) CHIEF SECRETARY, PUDUCHERRY (FAX NO 0413-2334145) ADMINISTRATOR, ANDAMAN & NICOBAR ISLANDS (FAX NO. 03192-232656) CHIEF SECRETARY, GOVT. OF TRIPURA (FAX NO. 0381-2414013, 2413200) CHIEF SECRETARY, GOVT, OF MIZORAM (FAX NO. 0389-2322745, 2320588) CHIEF SECRETARY, GOVT. OF MANIPUR (FAX NO. 0385-2452629) CHIEF SECRETARY, GOVT. OF NAGALAND (FAX NO. 0370-2270057) CHIEF SECRETARY, GOVT. OF ASSAM (FAX NO. 0361-2260900) CHIEF SECRETARY, GOVT. OF MEGHALAYA (FAX NO. 0364-2225978)

Sub: Depression over Westcentral Bay of Bengal

The depression over westcentral Bay of Bengal moved north-northwestwards with a speed of 11 kmph during past 6 hours and lay centred at 1730 hours IST of today, the 15th November over the same region near latitude 15.3°N and longitude 86.4°E, about 420 km southeast of Visakhapatnam (Andhra Pradesh), 550 km south-southeast of Paradip (Odisha) and 710 km south-southwest of Digha (West Bengal).

It is likely to move nearly northwards and intensify into a deep depression over Westcentral Bay of Bengal in the morning of 16th November. Thereafter, it would recurve north-northeastwards and reach Northwest Bay of Bengal off Odisha coast on 17th morning, and reach near Bangladesh and adjoining West Bengal coasts on 18th November morning.

Date/Time (IST)	Position (Lat. ^⁰ N/ long. ^⁰ E)	Maximum sustained surface wind speed (Kmph)	Category of cyclonic disturbance
15.11.23/1730	15.3/86.4	45-55 kmph gusting to 65 kmph	Depression
16.11.23/0530	16.5/86.4	50-60 kmph gusting to 70 kmph	Deep Depression
16.11.23/1730	17.8/86.7	50-60 kmph gusting to 70 kmph	Deep Depression
17.11.23/0530	18.8/87.3	50-60 kmph gusting to 70 kmph	Deep Depression
17.11.23/1730	19.7/87.9	50-60 kmph gusting to 70 kmph	Deep Depression
18.11.23/0530	20.7/88.7	50-60 kmph gusting to 70 kmph	Deep Depression
18.11.23/1730	21.7/89.8	45-55 kmph gusting to 65 kmph	Depression

Forecast track and intensity are given below:

<u>Warnings:</u>

(i) Rainfall Warning (graphics enclosed):

- Light to moderate rainfall at many places with isolated heavy to very heavy rainfall is very likely over coastal districts of Tamil Nadu & Puducherry on 15th November.
- Light to moderate rainfall at many places with isolated heavy rainfall is likely over coastal districts of Andhra Pradesh on 15th November.
- Light to moderate rainfall at a few places is likely over coastal districts of Odisha & West Bengal on 15th November. It would increase becoming light to moderate rainfall at many places with isolated heavy rainfall is likely on 16th & 17th November over coastal districts of Odisha & West Bengal.
- Light to moderate rainfall at many places with isolated heavy rainfall is likely over Nagaland, Manipur, Mizoram & Tripura during 16th to 18th November and over south Assam and east Meghalaya on 17th November.

(ii) Wind warning (graphics enclosed):

- Squally weather with wind speed reaching 35-45 kmph gusting to 55 kmph is likely to prevail over southwest Bay of Bengal along & off Tamil Nadu & Puducherry and Sri Lanka coasts on 15th & 16th November.
- Squally wind speed reaching 45-55 kmph gusting to 65 kmph is prevailing over westcentral and adjoining south Bay of Bengal and likely to increase becoming 50-60 kmph gusting to 70 kmph over westcentral Bay of Bengal on 16th November and over northwest and adjoining westcentral Bay of Bengal on 17th November.
- Along & off Andhra Pradesh Coast: Squally wind speed reaching 40-50 kmph gusting 60 kmph is likely on 15th & 16th November along & off south Andhra Pradesh coast and 15th to 17th along & off north Andhra Pradesh coast. It would decrease thereafter.
- Along & off Odisha Coast: Squally wind speed reaching 40-50 kmph gusting 60 kmph is likely during 15th evening. It is likely to increase gradually becoming 45-55 kmph gusting to 65 kmph from 16th morning, 50-60 kmph gusting 70 kmph from 16th evening till 17th evening and decrease thereafter.
- Along & off West Bengal Coast: Squally wind speed reaching 40-50 kmph gusting 60 kmph is likely during 16th morning. It is likely to increase gradually becoming 50-60 kmph gusting 70 kmph from 16th evening till 17th evening and decrease thereafter.
- Along & off Bangladesh Coast: Squally wind speed reaching 45-55 kmph gusting 65 kmph is likely from 16th evening till 18th morning and decrease thereafter.

(iii) Sea Condition:

- Rough to very rough sea condition is likely over
 - southwest Bay of Bengal along & off Tamil Nadu & Puducherry and Sri Lanka coasts on 15th &16th November.
 - westcentral and adjoining south Bay of Bengal on 15th & 16th November.
 - North and adjoining westcentral Bay of Bengal on 16th to 18th November.
 - Along & off south Andhra Pradesh coast on 15th & 16th November & north Andhra Pradesh coast on 15th to 17th November.
 - Along & off Odisha coast during 15th to 18th November.
 - Along & off West Bengal and Bangladesh coasts during 16th to 18th November

(iv) Fishermen Warning:

Fishermen are advised not to venture into

- Southeast & adjoining eastcentral Bay of Bengal and Andaman Sea on 15th November.
- Southwest Bay of Bengal on 15th & 16th November
- Westcentral Bay of Bengal during 15th to 17th November
- Northwest Bay of Bengal during 16th to 18th November
- Along & off Andhra Pradesh Coast during 15th to 17th November
- Along & off Odisha coast during 15th to 18th November
- Along & off West Bengal coast during 16th to 18th November
- Along & off Bangladesh coast during 16th to 18th November

The Fishermen out at sea are advised to return to coast.


(v) Damage Expected & Action Suggested for coastal areas of Odisha & West Bengal:

- Minor damage to loose/ unsecured structures.
- Some breaches in Kutcha road due to flooding.
- Minor damage to small trees like Banana. Papaya and Drumstick and ripe paddy crops.
- Partial Damage to standing crops in coastal areas of Odisha & west Bengal.
- Minor damage to Kutcha embankments.

The system is under continuous surveillance and the next message will be issued at 0230 hours IST of tomorrow, the 16th November, 2023.

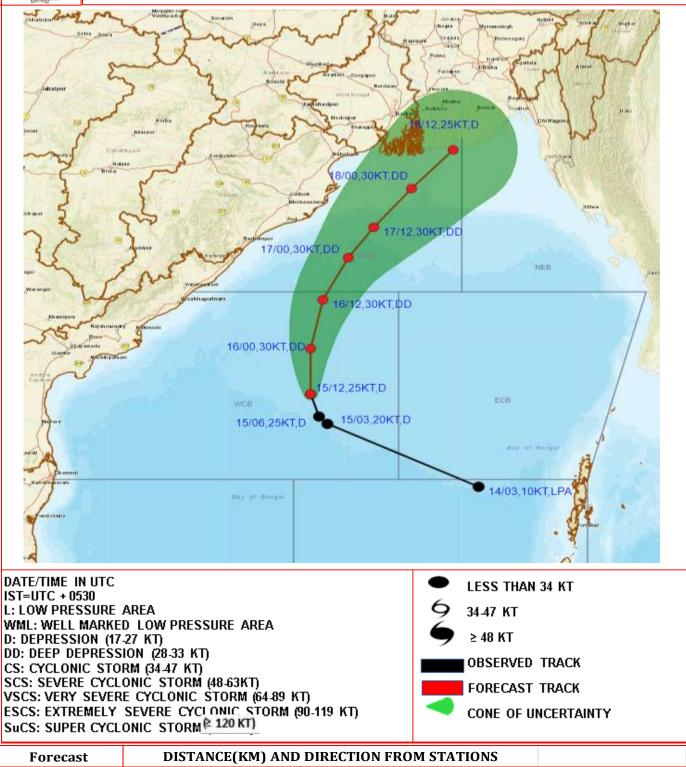
(Ananda Kumar Das) Scientist F, Cyclone Warning, New Delhi

Copy to: ACWC Mumbai/ ACWC Chennai/ ACWC Kolkata/CWC Ahmedabad/CWC Bhubaneswar/CWC Vishakhapatnam/CWC Thiruvananthapuram/MC Goa





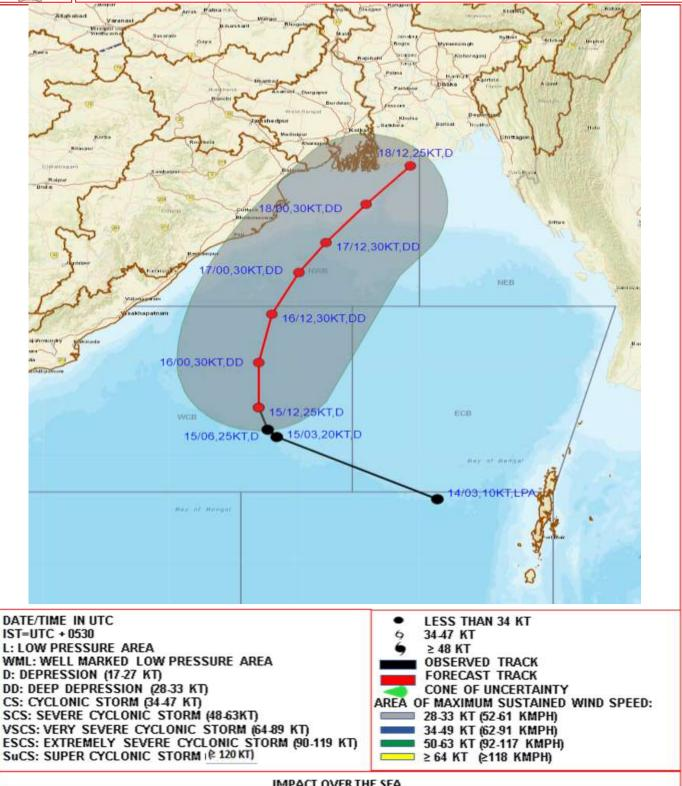
OBSERVED AND FORECAST TRACK AND INTENSITY ALONGWITH CONE OF UNCERTAINTY IN ASSOCIATION WITH DEPRESSION OVER WESTCENTRAL BAY OF BENGAL BASED ON 1200 UTC (1730 IST) OF 15TH NOVEMBER 2023.



Forecast	DISTANCE (KM) AND DIRECTION FROM STATIONS			
Date and Time	PARADIP (CWR)	DIGHA	VISHAKHAPATNAM	CHITTAGONG (AMBAGAN)
16.11.23/1200	270, S	430, S	370, E	730, SW
17.11.23/0000	160, SSE	300, S	450, ENE	600, SW
17.11.23/1200	140, ESE	220, S	530, ENE	500, SW



OBSERVED AND FORECAST TRACK AND INTENSITY ALONG WITH QUADRANT WIND DISTRIBUTION IN ASSOCIATION WITH DEPRESSION OVER WESTCENTRAL BAY OF BENGAL BASED ON 1200 UTC (1730 IST) OF 15TH NOVEMBER 2023.



MSW (knot/kmph)	Impact	Action
28-33 (52-61)	Very rough seas	Total suspension of fishing operations
34-49 (62-91)	High to very high seas	Total suspension of fishing operations
50-63 (92-117)	Very high seas	Total suspension of fishing operations
≥ 64 (≥118)	Phenomenal	Total suspension of fishing operations

WEATHER WARNING GRAPHICS

